PHILADELPHIA 2035

FORUM 2014



Alan S. Urek, AICP Natalie Shieh David Schaaf Incorporating Historic Preservation into Planning and Zoning

AGENDA

- Integrated Planning & Zoning Process; Philadelphia2035
 > Alan S. Urek, AICP
- > The New Zoning Code
 > Natalie Shieh

- > Historic Preservation in the Citywide Vision and District Plans > David Schaaf
- > Question & Answer Period



Integrated Planning & Zoning Process; Philadelphia2035

Alan S. Urek, AICP





Integrated Planning & Zoning Process



www.phila2035.org

citizens planning institute

Plan on

A Better Philadelphia

The Citizens Planning Institute's mission is to empower citizens to take a more effective and active role in shaping the future of their neighborhoods and of Philadelphia, through a greater understanding of city planning and the steps involved in development projects.


www.phila2035.org

PHILADELPHIA 2035

> STARTS HERE



PHILADELPHIA 235 = Citywide Vision + District Plans



Phase 1: Citywide Vision

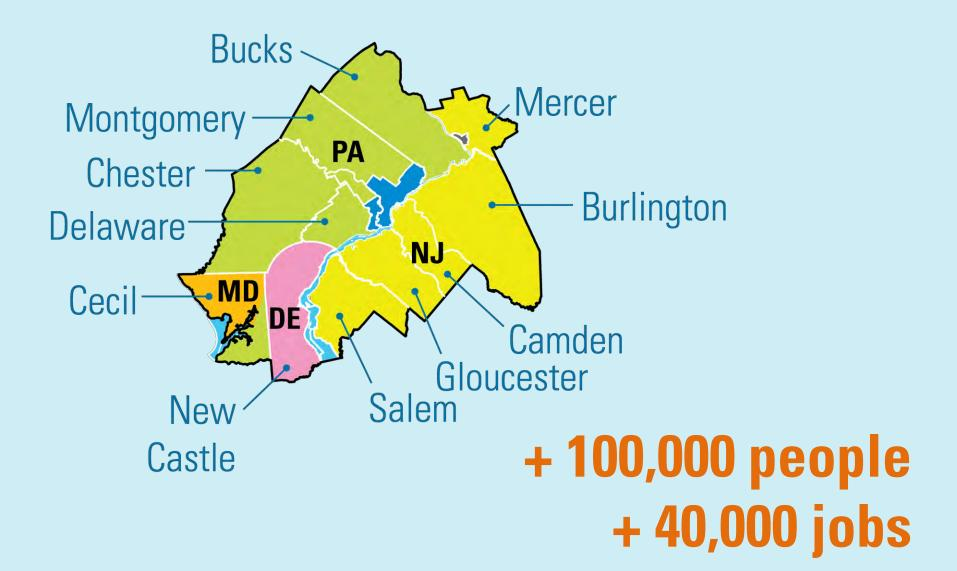


Phase 2: 18 District Plans

Philadelphia's Growth



Center of the Region





Diverse, Authentic Neighborhoods







THRIVE CONNECT RENEW

3 Themes	9 Elements	25 Topics
THRIVE >	Neighborhoods Economic Development Land Management	Neighborhood Centers Housing Metropolitan and Regional Centers Industrial Land Institutions Cultural Economy Vacant Land and Structures Land Suitability Municipal Support Facilities
CONNECT >	Transportation Utilities	Transit Complete Streets Streets and Highways Airports, Seaports, and Freight Rail Consumption, Capacity, and Condition Broadband Infrastructure
RENEW >	Open Space Environmental Resources Historic Preservation Public Realm	 Watershed Parks and Trails Waterfronts Neighborhood Parks and Recreation Air Quality Water Quality Tree Cover Cultural, Historical, Archeological Resources Heritage Tourism Development Patterns Urban Design



CONNECT



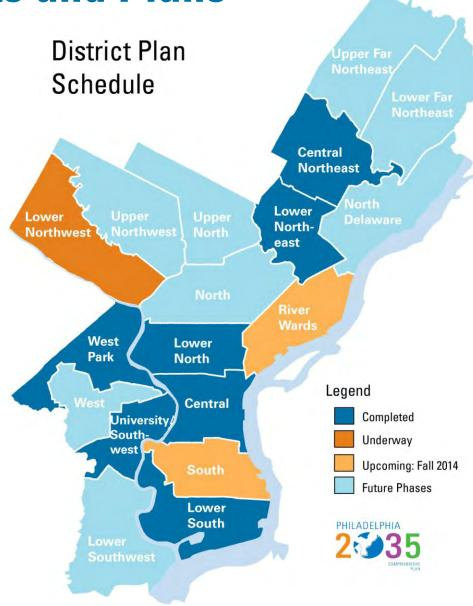


Documents and Plans



In Effect August 2012





The New Zoning Code

Natalie Shieh







Zoning Code Reform Project

- The Zoning Code Commission 2007 formed through a Charter change to analyze and recommend improvements to the Philadelphia Zoning Code
- The 31-member Zoning Code Commission includes community, business, and professional representatives
- Team of local and national consultants provide a variety of resources

Dec 22, 2011 • Enactment of the New Zoning Code



ZCC Stakeholder Goals

- Provide consistency and understandability of the zoning code
- Make future construction and development more predictable
- Encourage high quality, positive development
- Preserve the character of existing neighborhoods
- Involve the public in development decisions

Historic Preservation Elements of the New Code

Historic Preservation Ordinance

Façade Review

Neighborhood Conservation Districts

Civic Design Review

Historic Preservation Ordinance

<u>1955</u>

First historic preservation ordinance adopted establishing the PHC with authority to designate buildings.

Ordinance revised adding the authority to designate public interiors.

1985

Ordinance revised adding the authority to designate structures, sites, objects and districts.

PHC's authority preserved in the new zoning code in Chapter 14-1000.



Neighborhood Conservation Districts

- In 2008, authority granted to the Philadelphia City Planning Commission to administer building and site design regulations in designated "Neighborhood Conservation Districts"
- Design guidelines are specific to each district
- Two existing districts: Queen Village, Overbrook Farms



Civic Design Review

Creation of a new Civic Design Review Committee as a subcommittee of PCPC to assess the public realm impacts of "major" development projects






Evaluation criteria: site design, building design, parking design, open space, sustainable design elements

Integrating Historic Preservation

David Schaaf








Historic Preservation

Implicit or Explicit?



Historic Preservation

Implicit or Explicit?



Philadelphia2035 Topics

3 Themes and 9 Elements

25 Topics with Goals

> THRIVE Neighborhoods Economic Development Land Management	Neighborhood Centers Housing Metropolitan and Regional Centers Industrial Land Institutions	Cultural Economy Vacant Land/Structures Land Suitability Municipal Facilities
> CONNECT Transportation Utilities	Transit Complete Streets Streets and Highways Airports, Seaports, and Freight Rail Consumption, Capacity, and Condition Broadband Infrastructure	
> RENEW Open Space Environmental Resources <u>Historic Preservation</u> Public Realm	Watershed Parks and Trails Waterfronts Neighborhood Parks and Recreation Air Quality Water Quality Tree Cover <i>Cultural & Historic Resources</i>	<u>Heritage Tourism</u> Development Patterns Urban Design




- **1.1 Strengthen neighborhood centers by:**
- > clustering community-serving public facilities
- > developing viable commercial corridors> promoting transit-oriented development
- 1.2.1 Stabilize and upgrade existing housing stock
- 1.2.3 Promote new affordable housing developments to strengthen existing neighborhood assets






Land Management

- 3.1.2 Prevent abandonment of land and structures
- 3.1.3 Reuse vacant land and structures in innovative ways
- > Promote adaptation of vacant buildings for creative, mixeduse development





- 4.1.1 Invest in existing transit infrastructure to improve service and attract riders
- > Improve transit stop and stations
- > Rehabilitate City Hall/15th Street Station
- > Expand intermodal transit center at 30th Street Station





- 8.1.1 Preserve culturally, historically, architecturally significant buildings, sites, structures and districts
- > Create & maintain a preservation plan
- > Promote tax incentives for rehabilitation of locally designated resources
- > Create a public source of information on how to rehab and repair older homes
- > Ensure adequate funding for city-owned historic properties





8.1.2 Rehabilitate abandoned industrial infrastructure for new uses and to create new neighborhood anchors





8.1.3 Preserve and reuse all "at risk" historic anchor buildings, commercial corridor buildings and district elements







8.1.4 Protect archaeological sites








8.1.5 Ensure maintenance and management of cemeteries and religious properties.








8.1.6 Preserve historically significant viewsheds and landscapes





Historic Preservation

8.1.7 Preserve cultural and ethnic traditions, places and resources













203 > DISTRICT PLAN CENTRAL

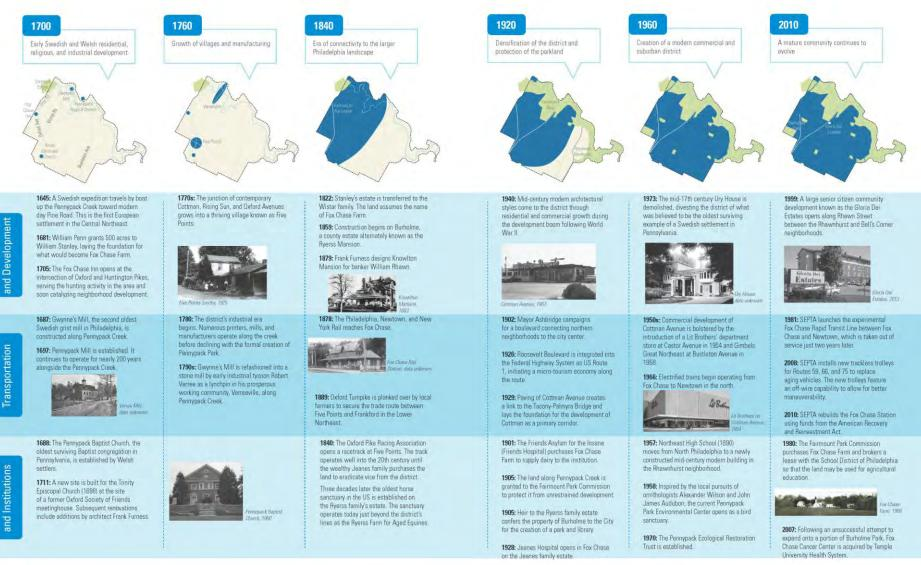
NORTHEAST


PHILADELPHIA





Timeline: showing development of the district





LNE 40: Protect the character of the Northwood neighborhood through: > Designation of the "Lower Northeast Suburban Development Thematic Historic District" > Develop a Neighborhood Conservation Overlay








LNE 40: Create a strategic plan for the reuse and stabilization of Mount Moriah Cemetary









CNE 31: Enhance the architectural integrity of commercial corridors that reflect the unique concentration, identity, and place-making value of Midcentury Modern architecture.






CTR 63 Issue RFPs for the preservation and reuse of defunct and vacant school properties



Implementation



CW 8.1.2.b Promote reuse of industrial infrastructure for new uses, such as the Reading Viaduct







WP 77 Designate the Japanese House and Gardens to the Philadelphia Register

WRAP UP

- > Integrated Planning & Zoning Process; Philadelphia2035
- > The New Zoning Code
- > Historic Preservation in the Citywide Vision and District Plans





QUESTIONS?



www.phila2035.org