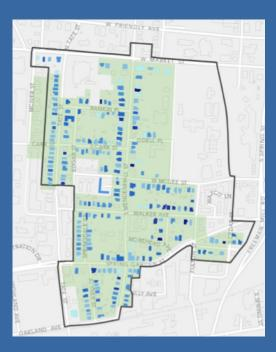
Preservation Economics: Numbers Tell the Story

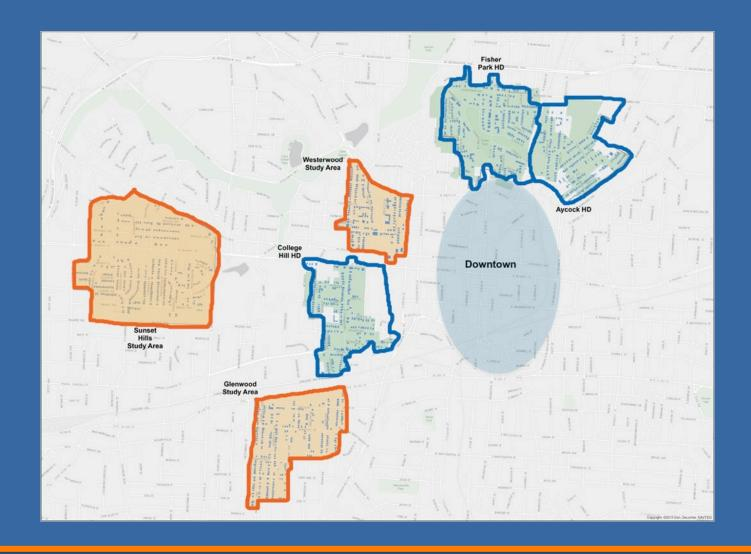
taking the long view





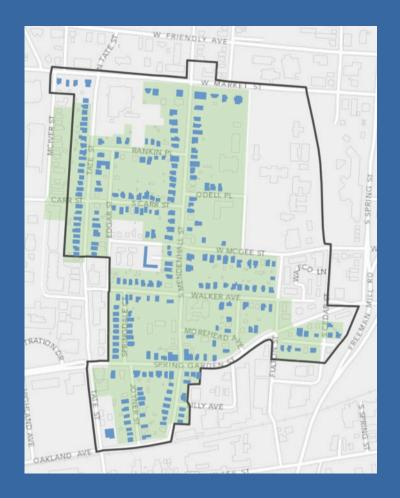


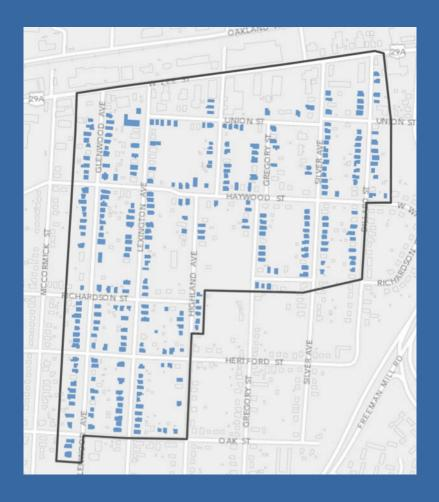
Tracking the Impact of Local Historic District Designation on Property Values, Greensboro, NC, 1972-2012



Greensboro Local Historic Districts and Study Areas

3 local historic districts paired with 3 non-district study areas 1593 properties tracked over a 40 year time frame





College Hill Historic District

Glenwood Study Area

Local district designated in 1980



National Register District





College Hill Historic District

Glenwood Study Area



College Hill Historic District



Glenwood Study Area





College Hill Historic District

Glenwood Study Area





Fisher Park Historic District

Sunset Hills Study Area

Local district designated in 1982



National Register District





Fisher Park Historic District

Sunset Hills Study Area







Sunset Hills Study Area





Fisher Park Historic District

Sunset Hills Study Area



Aycock Historic District



Westerwood Study Area

Local district designated in 1984



National Register District



Aycock Historic District



Westerwood Study Area



Aycock Historic District



Westerwood Study Area

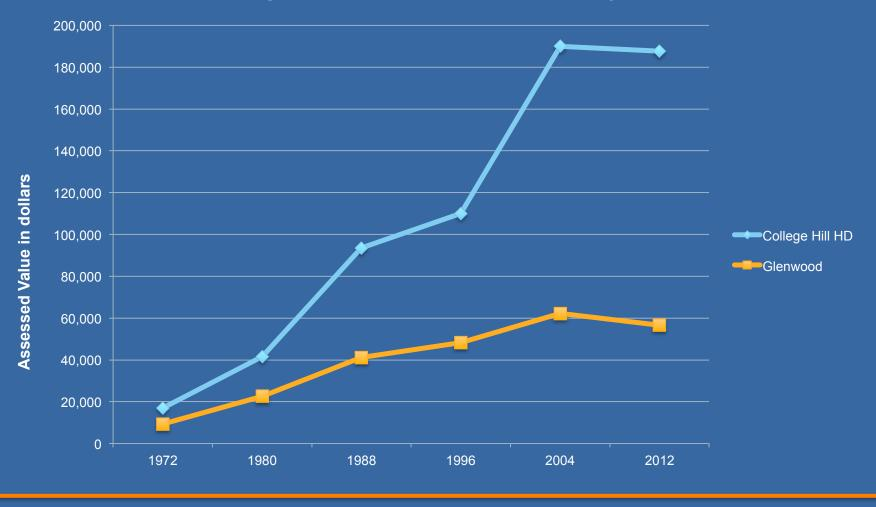


Aycock Historic District



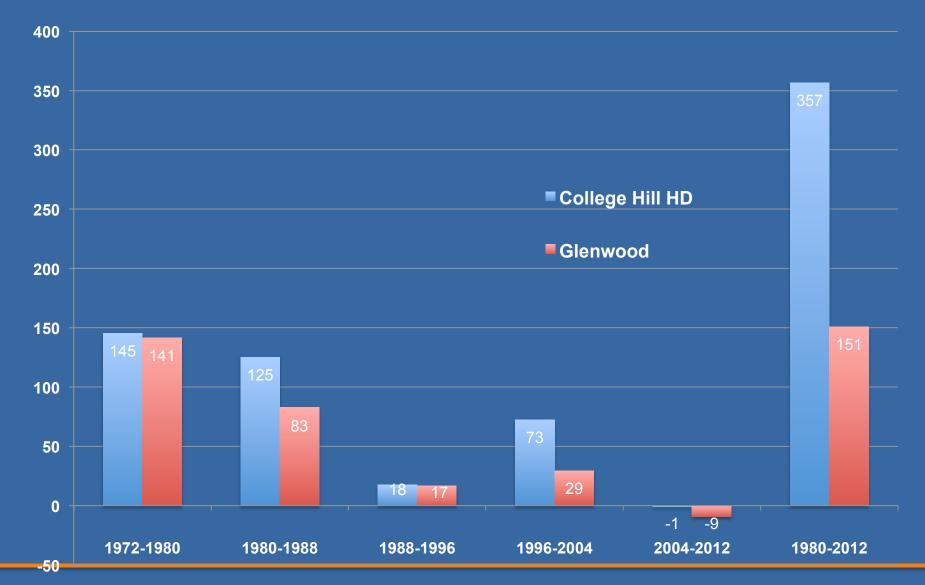
Westerwood Study Area

College Hill HD and Glenwood Study Area



College Hill Glenwood

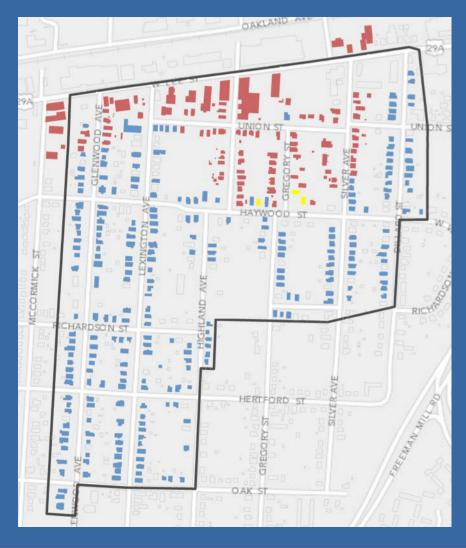
16,941 9,336 41,588 22,54<u>1</u> 93,631 41,208 110,089 48,153 189,906 62,293 187,722 56,540



Percent Change in Assessed Value: 1972-2012







Glenwood Study Area 2012

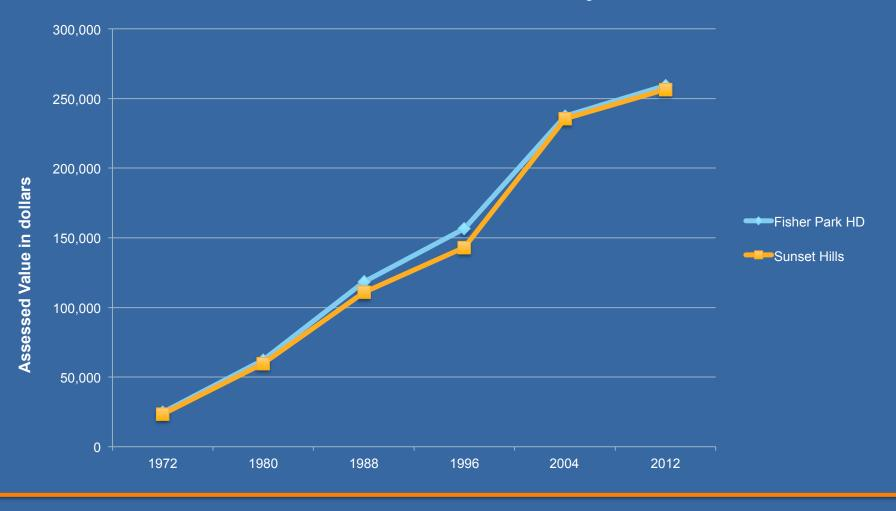


Properties acquired by UNCG

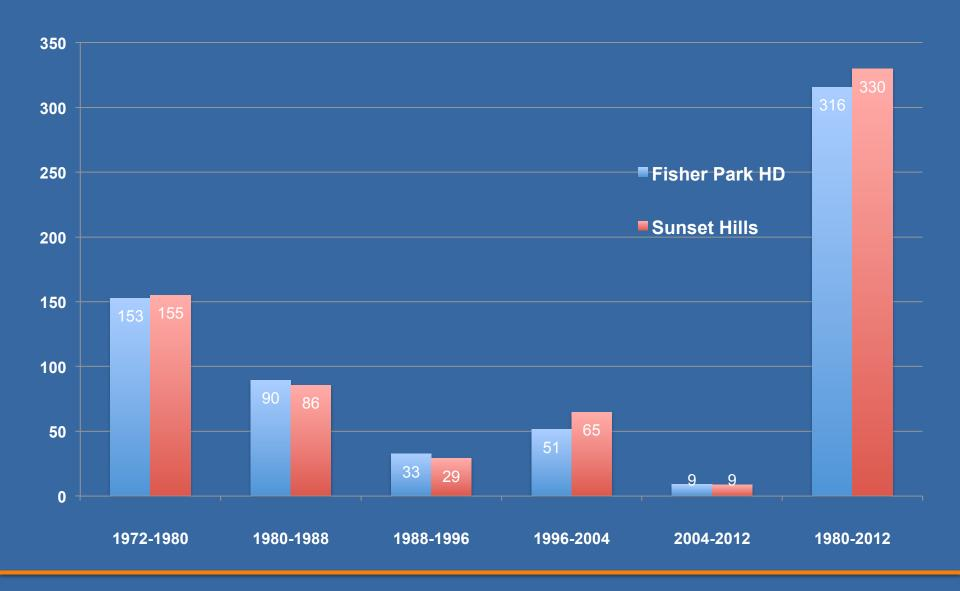


Properties acquired by Preservation Greensboro

Fisher Park HD and Sunset Hills Study Area

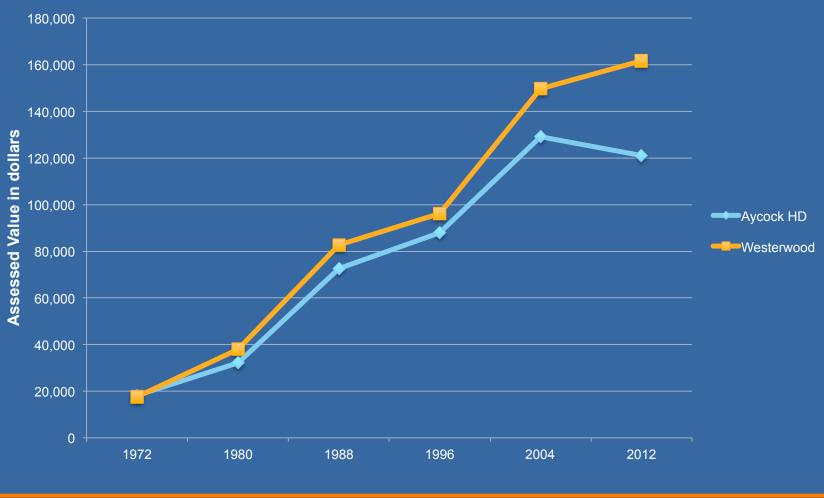


Fisher Park Sunset Hills 24,683 23,427 62,386 59,724 118,254 110,871 156,707 143,088 237,285 235,647 259,242 256,625



Percent Change in Assessed Value: 1972-2012

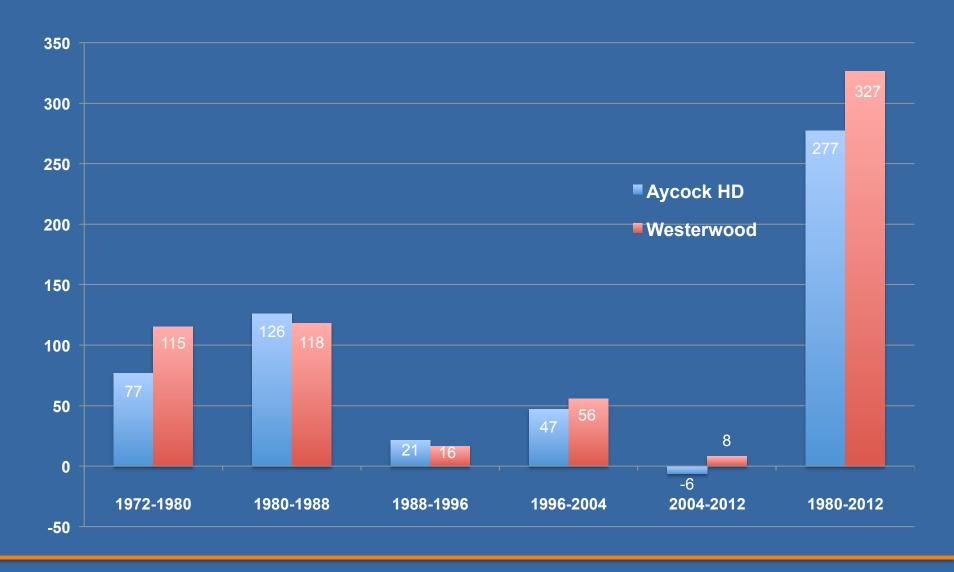
Aycock HD and Westerwood Study Area



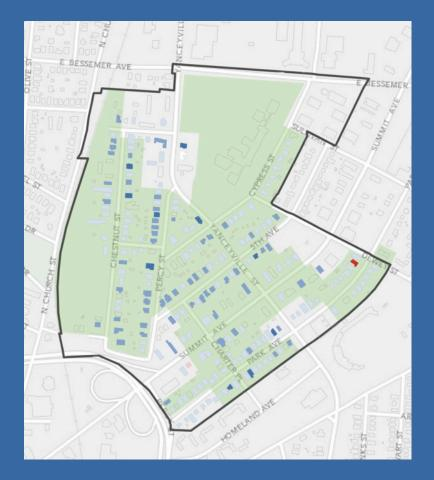
Aycock Westerwood 18,186 17,607 32,115 37,984

72,572 82,709 87,982 96,233

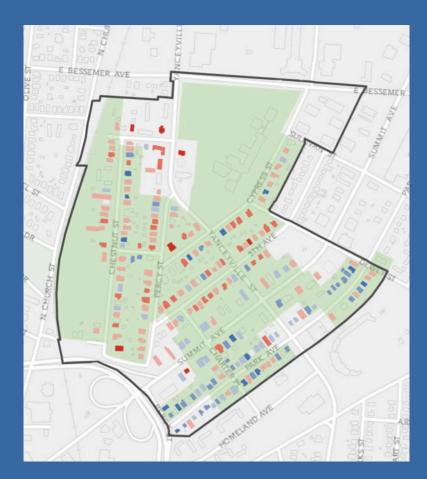
129,237 149,818 121,162 161,791



Percent Change in Assessed Value: 1972-2012



1996-2004

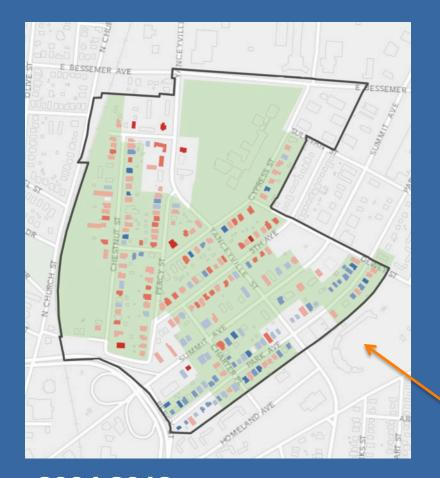


2004-2012

Aycock District Percent Change for Last Two Assessments









2004-2012

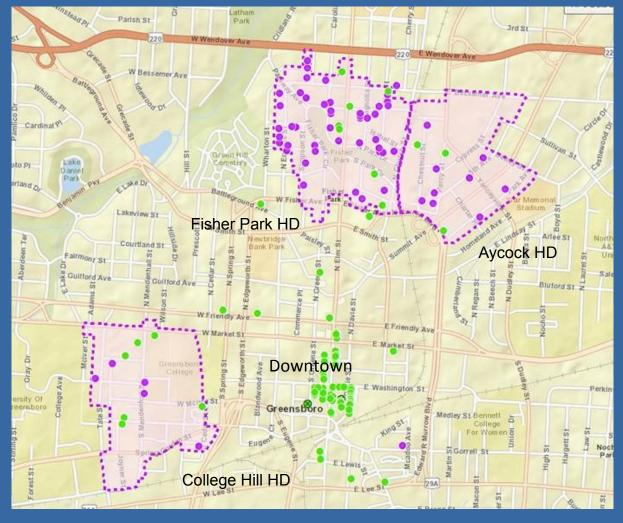
War Memorial Stadium

Aycock Historic District





Westerwood Study Area



HP Tax credit projects

Fisher Park HD = 59

College Hill HD = 11

Aycock HD = 12

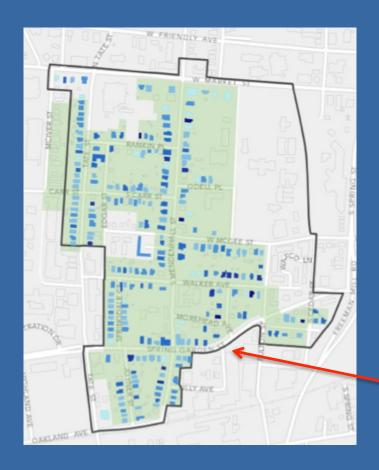
Map courtesy of the NC SHPO

Preservation Tax Credit Projects in Greensboro

non-income producing projects



income-producing projects

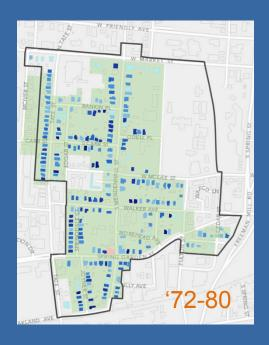


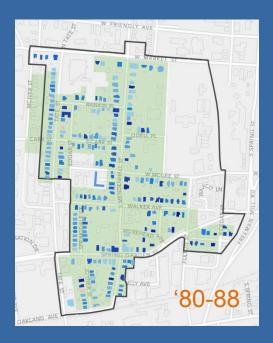


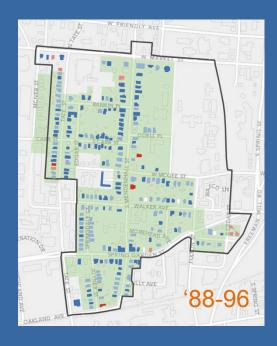
College Hill HD

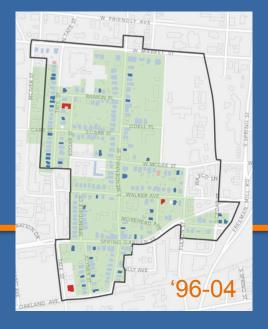
The Province, \$15 million student housing infill

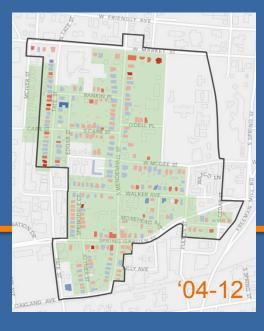
New Construction in the Historic District





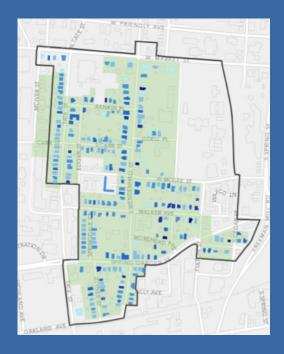


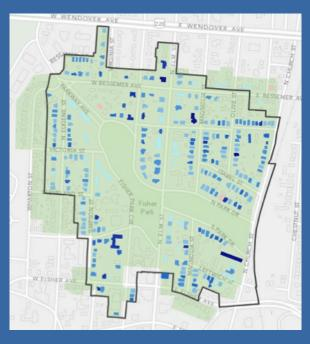




- increase
- decrease

College Hill HD percent change by property







College Hill HD

Fisher Park HD

Aycock HD

Historic Districts Percent Change By Property 1980-2012





By the numbers

District and study areas increased at rates above the average in Greensboro and above the rates of post-1950s neighborhoods. This trend is continuing.

The loss of historic properties in the three historic districts was minimal in the last 16 years:

College Hill HD: 4 Glenwood: 28
Fisher Park HD: 6 Sunset Hills: 6
Aycock HD: 5 Westerwood: 13

Related Observations

District Designation appears to have offered protection from expansions like the UNCG expansion into Glenwood.

Design review due to district designation has resulted in new construction that is vetted by the community for compatibility.

Greensboro Historic Districts Property Values Study

Limitations and other variables

Straightforward study does not factor:

property sales patterns construction permits issued foreclosure patterns owner/tenant occupancy ratio demographics of residents

Change in assessment by Guilford County as of 2012:

factored in number of low-income households in 2012 moving to assessments every 5 years instead of 8

Greensboro district property values study



Matthew Catanzarite
GIS mapping



Catherine French data collection

Sunny Stewart excel mentor

Special thanks goes to these three talented individuals for their invaluable support on this project.